Permit #: SPEV-200159-2024 Application Date: 12/05/2024 Issue Date:



City of Tulsa SPECIAL EVENT PERMIT APPLICATION

Summary of Event

Name of Event: Saint Francis Tulsa Tough McNellie's Blue Dome Date(s) of Event: Friday, June 6, 2025

Location Address: Start: 300 S Elgin Ave Council District(s): 1

End: 300 S Greenwood Ave

Event Description: Criterium Bike Race and Festival. 19th Annual Saint Francis Tulsa Tough Event.

Event Category: Athletic/Recreation

Event Includes: Amplified Sound, Tent/Canopy, Generator/Electricity, Beer/Alcohol Sales, Public Right of Way,

Lane Closure, Food Sales, Fireworks/Pyrotechnics, Merchandise Sales, No Parking Signage,

Sidewalk Closure, Private Property, Street Closure

Anticipated Attendance: Total: 15000 Per Day: 15000
Anticipated Participants: Total: 1000 Per Day: 1000

Number of Events for Monthly Event: No

Host Organization, Applicant and Professional Event Organizer Information

Host Organization: Tulsa Tough, Inc. Website:https://www.tulsatough.com/

Chief Officer of Host Organization: Malcolm McCallom

Email and Phone: <u>malcolm@tulsatough.com_918-633-0880</u>

Applicant Name: <u>Brad Spear</u>

Email and Phone: <u>brad@tulsatough.com 918-633-7137</u>

Professional Event Organizer:

Email and Phone:

On-site Contact: Brad Spear Mobile: 918-633-7137

Billing Contact: Tulsa Tough, Inc. Phone: 918-633-7137

Billing Address: 824 E Admiral Blvd Unit B

Tulsa, OK 74120

Event Timeline and Lane/Street Closure Information

 Event Setup:
 Date:
 06/06/2025
 Time:
 0600

 Street Closure for Event Setup:
 Date:
 06/06/2025
 Time:
 0600

Street(s) to be Closed for Event Setup: <u>See Blue Dome Schedule (0600 Phase 1, 0900 Phase 2, 1500 Phase</u>

<u>3)</u>

 Event Start:
 Date:
 06/06/2025
 Time:
 1630

 Street Closure for Event Start:
 Date:
 06/06/2025
 Time:
 0600

Street(s) to be Closed for Event Start: See Blue Dome Schedule (0600 Phase 1, 0900 Phase 2, 1500 Phase

<u>3)</u>

Run, Walk, Parade Start Time: N/A

Daily Event Hours: <u>1630-2300</u>

 Event End:
 Date:
 06/06/2025
 Time:
 2300

 Street Reopens after Event End:
 Date:
 06/07/2025
 Time:
 0100

 Event Teardown:
 Date:
 06/06/2025
 Time:
 2300

 Street Reopens after Event Teardown:
 Date:
 06/07/2025
 Time:
 0100

Secondary Permits Required

Beer Sales, Alcohol Sales: Free Beer, Free Alcohol (Spirits), Free Wine

Number of Food Vendors: 10

Number of Food Trucks: 10

Food Cooked on-site: Yes Fuel(s) to be used: Electric, Gas

Number of Item Vendors: 15 Number of Service Vendors: 15

Number & Sizes of Tents: 23-10x10, Provider and Phone: Party Pros Rentals (918) 519-5551

7-20x20, 1-40x80, 1-40x280, 1-40x120

Number of Inflatables: No 0 Provider and Phone: NA Number of Amusement Rides: No 0 Provider and Phone: NA

Use of fireworks, rockets, lasers, or other pyrotechnics: Yes

Provider and Phone: TBD (looking at using Cold Spark machines)

Security, Medical, Traffic Control, Crowd Management and Parking Plans

Security and/or Police: Yes Contact, Email and Phone: TPD Special Events Unit (918) 586-6054, Signal Security

(918) 289 6835. See the Tulsa Police Department

Communication & Contingency Plan

Medical and/or First Aid Services: Yes Contact, Email and Phone: Tulsa Fire Department - Chief Jarrod Perry

(918) 760-4507. First Aide - Janell Whitt (918)

230-2510. See Emergency Medical Plan

Traffic Control Barricade Company: Yes Contact, Email and Phone: Action Safety Supply (918) 234-8222,

ben@actionsafetysupply.com

Equipment Setup: Date: 06/06/2025 Time: 0600 Equipment Pickup: Date: 06/07/2025 Time: 1200

Crowd Management Fencing Company: Yes Contact, Email and Phone: Zoom Fence (813) 785-9938, Brad

Diggans, brad@zoomfence.com

Equipment Setup: Date: 06/06/2025 Time: 1100 Equipment Pickup: Date: 06/06/2025 Time: 2315

Parking Type: Parking Garage, Street, ADA parking available, Paved Lot

Transportation Service: Shuttle Service

Transportation Service: Contact, Email and Phone: 918 Shuttle LLC (918) 748-8853, info@918shuttle.com (For VIP

Area Only)

Sponsor and Other Event Information

Event Sponsor(s): Saint Francis Health System

McNellie's Group

Park: No Name of Park and Location: N/A

Drone: Yes

Portable Toilets: Yes Provider and Phone: At Your Service (918) 272-0568

Total Number of Portable Toilets: 31 Number of ADA Accessible Portable Toilets: 5

Equipment Setup: Date: <u>06/06/2025</u> Time: <u>0600</u> Equipment Pickup: Date: <u>06/06/2025</u> Time: <u>2300</u>

Other Event Information: See Attachments

Entertainment and Related Activities

Number of Stages: 0 Number of Performers/Bands: 0

Performer/Band name and music type: N/A

Sound Amplification: Yes Start Time: 1100 Finish Time: 2300

Please describe the sound equipment that will be used for your event: Stage announcer amplification 8-12 speakers around the course

Sound checks conducted prior to the event: Yes Start Time: 1030 Finish Time: 1100

Hot air balloons, fire lanterns or similar devices used at event: No Describe:

N/A

Use of any signs, banners, decorations, or special lighting used at event: Yes Describe:

Banners on barricades and light towers along course and in parking lots used.

Mitigation of Impact

Please describe your plan for cleanup and removal of recyclable goods, waste and garbage during and after your event: 10-15 dedicated staff to monitor venue during build, during event and post event

Number of Trash Receptacles: 50 Number of Dumpsters: 4 Number of Recycling Containers: 0

Cleanup Service: Yes Provider and Phone: Joyce Goudeau Services (918) 313-8497

Presented Event Concept to:

Residents, Business Assn, Businesses, Places of Worship

If not presented, please explain:

N/A

Affidavit of Applicant

I certify that the information contained in this Application is true and correct to the best of my knowledge and belief. That I have read, understand, and agree to abide by the rules and regulations governing this Event. I agree to comply with all requirements of the City, County and State, and any other regulatory entity related to this Event. I agree to pay and be financially responsible for any costs and fees that may be incurred by the City of Tulsa due to the Event. I further agree to indemnify and hold harmless the City of Tulsa, and all City of Tulsa officers, employees, agents, representatives, from any claims (including cost of defending such claims) or damages that may arise from activities related to the Event. I understand that a Permit does not excuse my failure to comply with orders of law enforcement personnel, firefighters, City Event personnel, or emergency workers, and does not provide immunity from civil claims of third parties that are based upon injuries sustained at, or in conjunction with this Event.

nitials:	On File

For City of Tulsa Special Events Committee Use Only		
Date received: 12/05/2024 Date routed:	01/02/2025	Date for review: 01/29/2025
Special Events Committee Recommendation:		Yes
Date routed to Mayor:	Mayor's Recommendation:	Yes
Date routed to Council:	City Council Approval:	Yes □ No □
Date Permit Issued:	Comments: SEC meeting	g 01/08/2025. Mayor agenda
01/15/2025. City Council agenda 01/29/2025.		



Blue Dome Criterium

Friday, June 6, 2025

Set Meters to no parking the night before

Phase 1

5:00 AM Barricades on the side of the streets early morning

6:00 AM Close Frankfort from 2nd St to 3rd Street (local traffic only – Phat Tire and Fleetfeet)

6:00 AM Close 3rd Street between Greenwood and Elgin including Greenwood

6:00 AM Close ally to the W of FleetFeet

6:00 AM Close Elgin between 1st and 3rd

6:00 AM Close 2nd between Elgin and Greenwood

Phase 2

9:00 AM Close Detriot between 3rd and 1st

9:00 AM Close 1st Street From Cincinnati to Elgin

9:00 AM Close whole course (2nd, Cincinnati)

3:00 PM Racers on the course

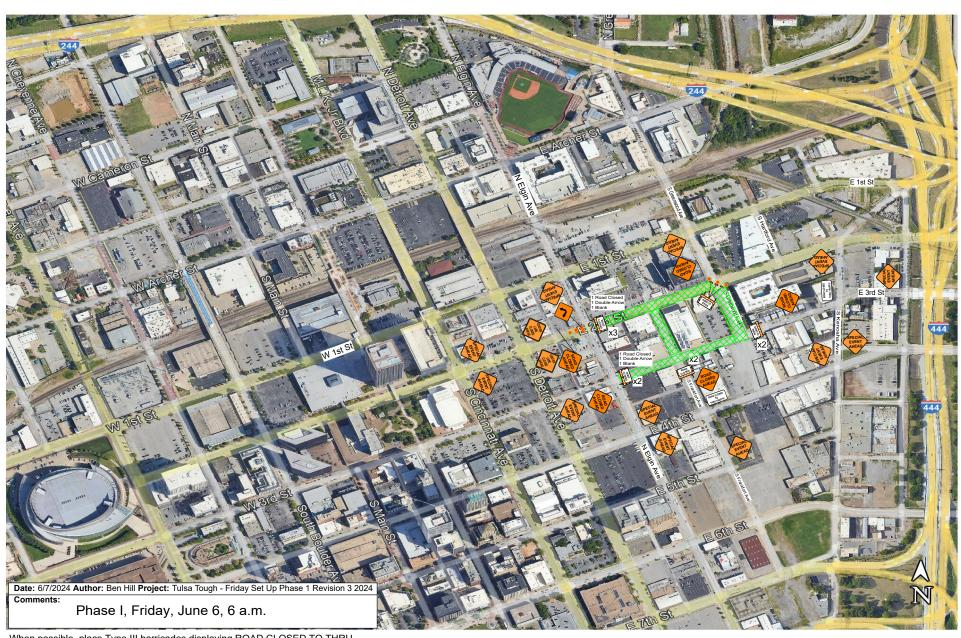
4:30 PM First Race Starts

10:00 PM Last race finishes (Podiums)

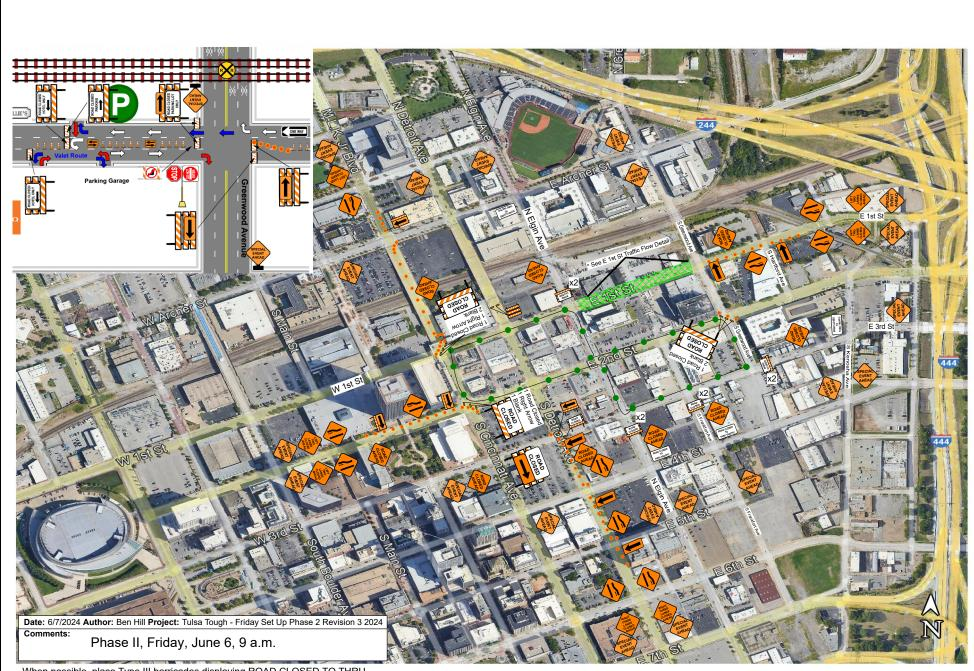
2:00 AM Open Streets

Phase 3

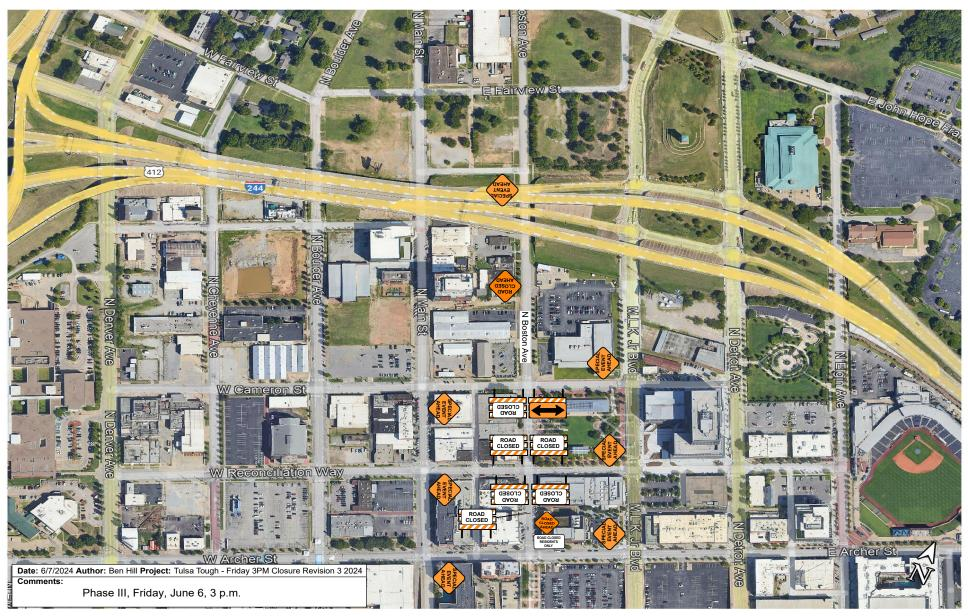
Friday, June 6th, 2025 at 3:00 PM Barricades on Boston South of Reconciliation Way for placement of S/F truss and trailer and TV Production: Boston from Archer to Reconciliation Way. Reconciliation Way will remain open until 5:00 am June 7, 2025.



When possible, place Type III barricades displaying ROAD CLOSED TO THRU TRAFFIC, ROAD CLOSED RESIDENTS ONLY, etc. signs in the street (e.g., in the buffer zone/bike lane/parking space against the curb, not on sidewalks, grass or lawns). If traffic approaches from both sides, then both sides of the barricades need to be retroreflective.



When possible, place Type III barricades displaying ROAD CLOSED TO THRU TRAFFIC, ROAD CLOSED RESIDENTS ONLY, etc. signs in the street (e.g., in the buffer zone/bike lane/parking space against the curb, not on sidewalks, grass or lawns). If traffic approaches from both sides, then both sides of the barricades need to be retroreflective.



When possible, place Type III barricades displaying ROAD CLOSED TO THRU TRAFFIC, ROAD CLOSED RESIDENTS ONLY, etc. signs in the street (e.g., in the buffer zone/bike lane/parking space against the curb, not on sidewalks, grass or lawns). If traffic approaches from both sides, then both sides of the barricades need to be retroreflective.

